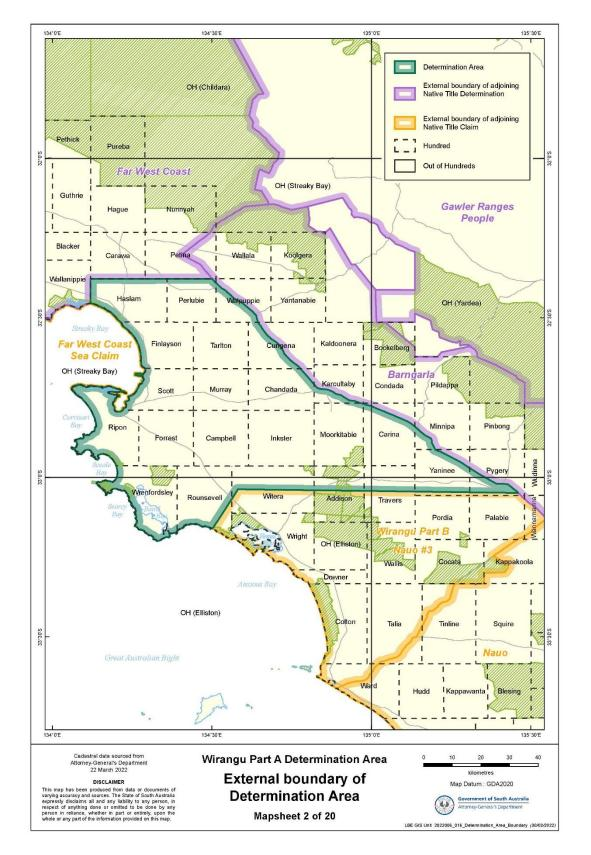
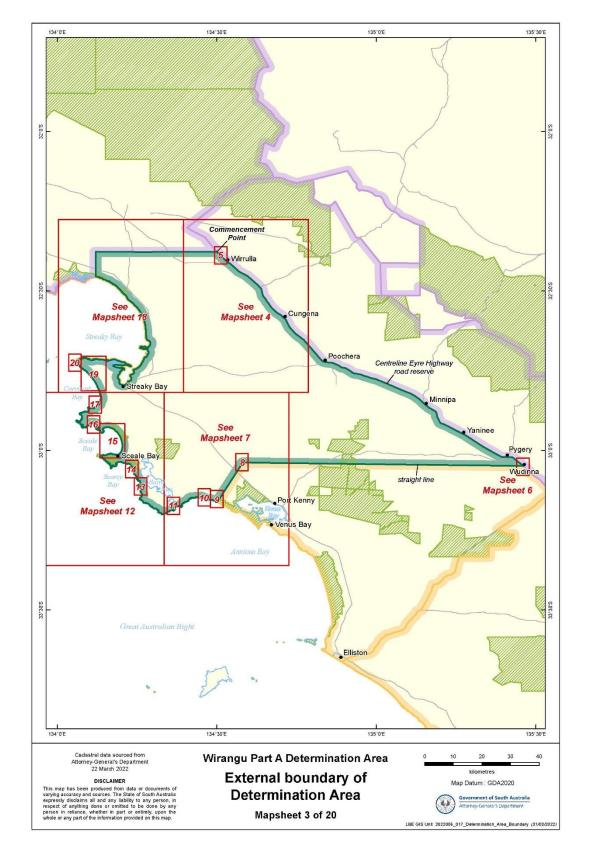


SCHEDULE 2 Part A: Map of the External Boundaries of the Determination Area

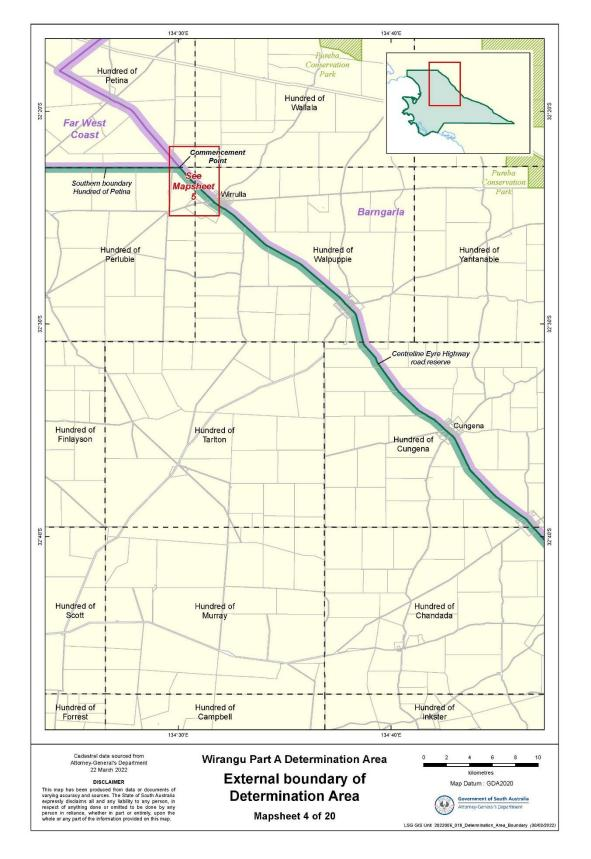




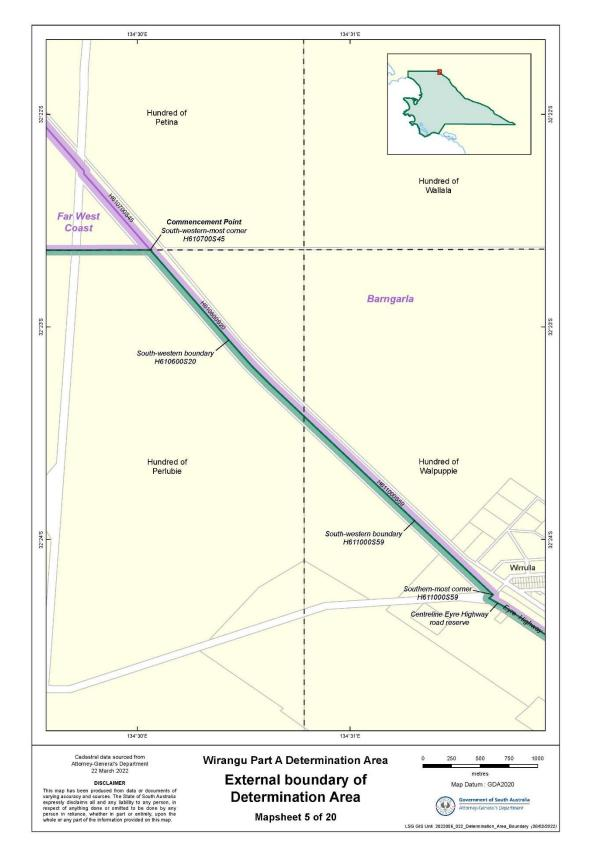




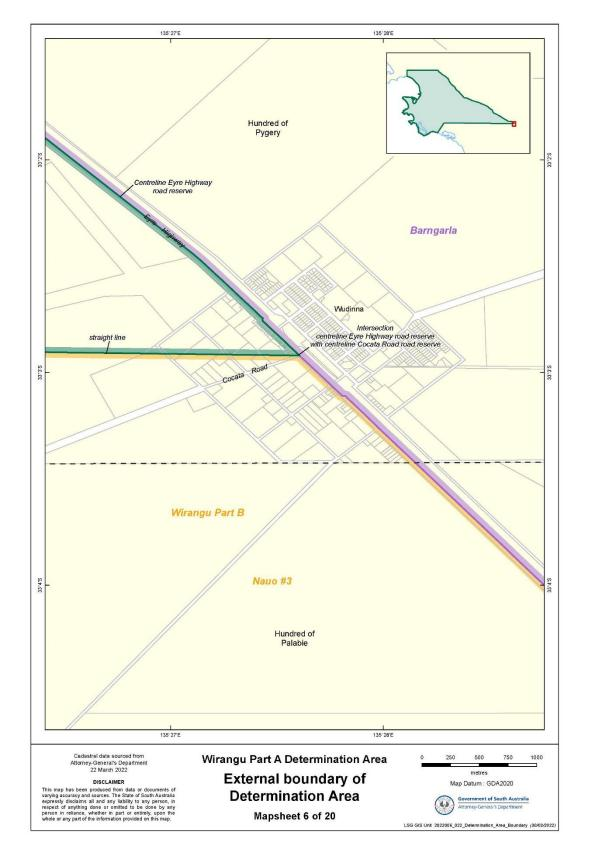




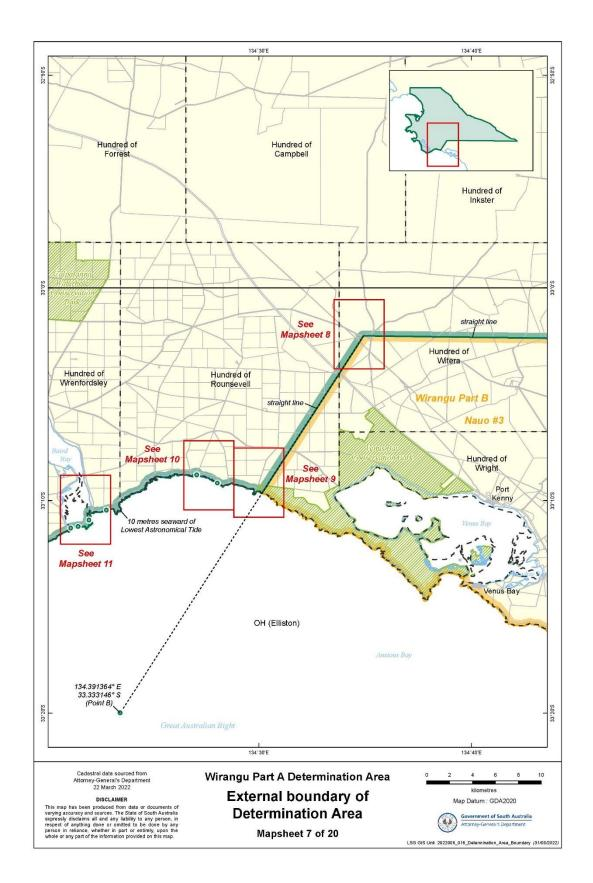




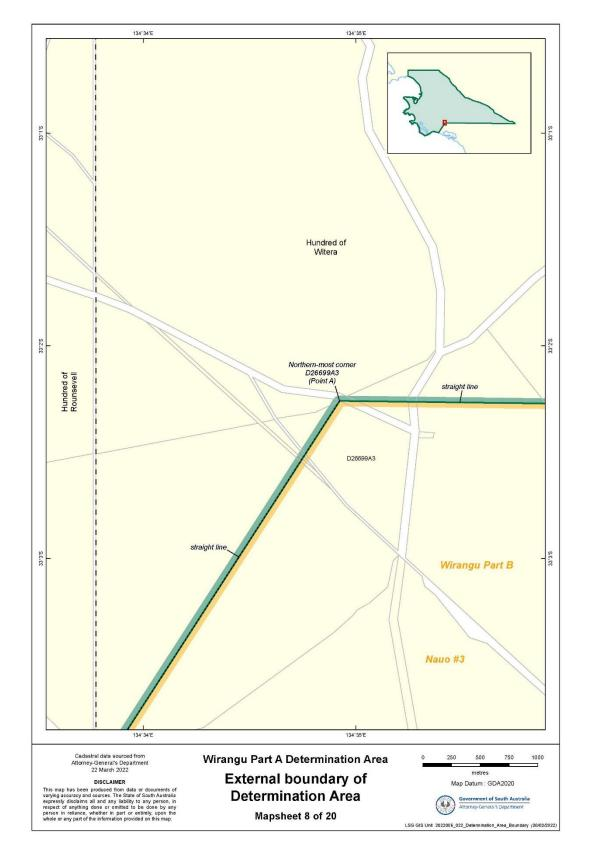




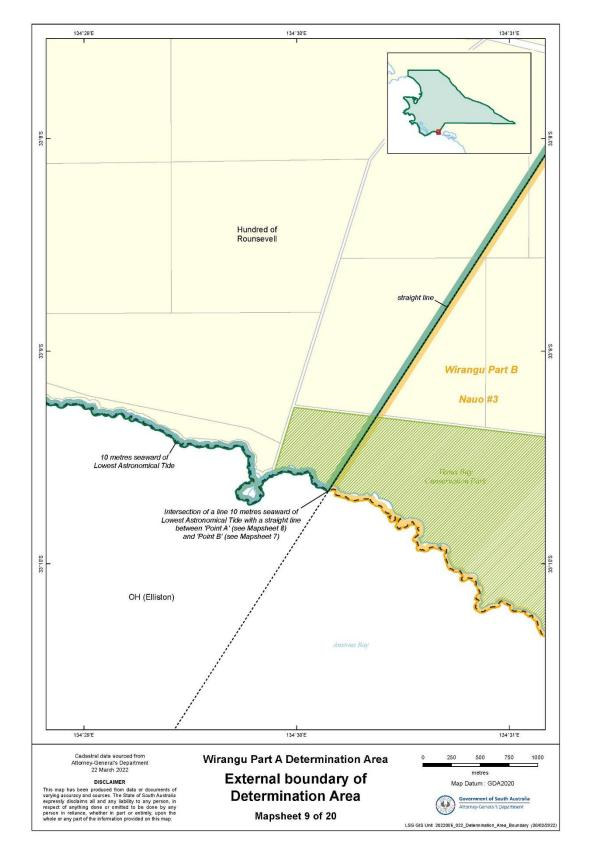




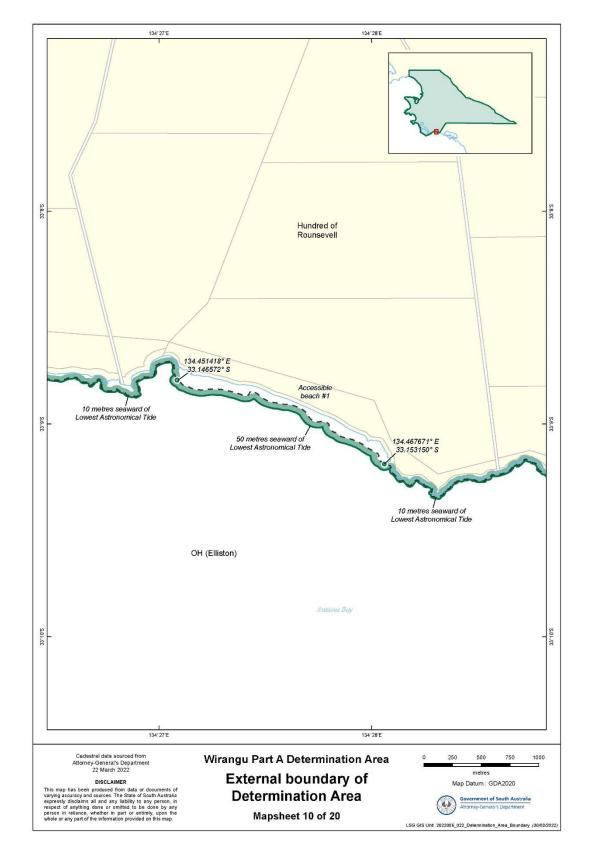




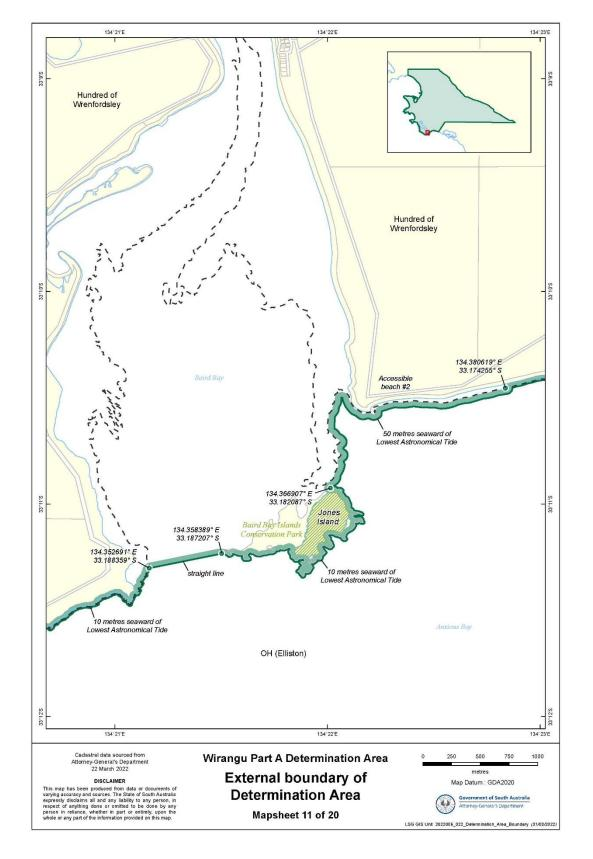




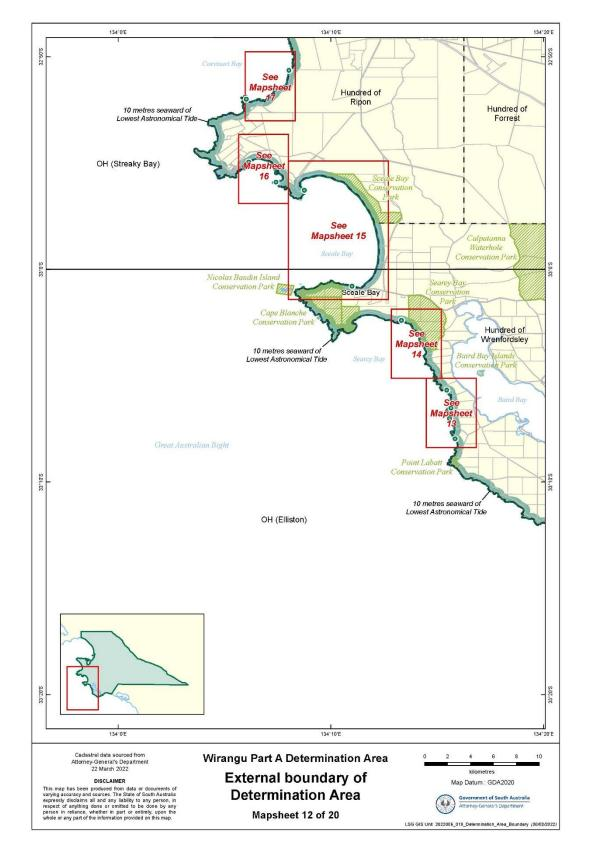




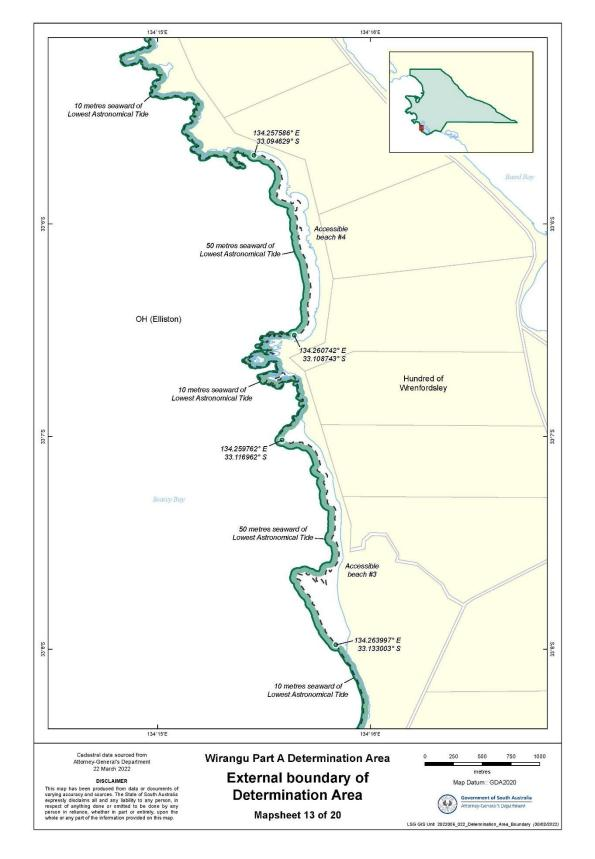




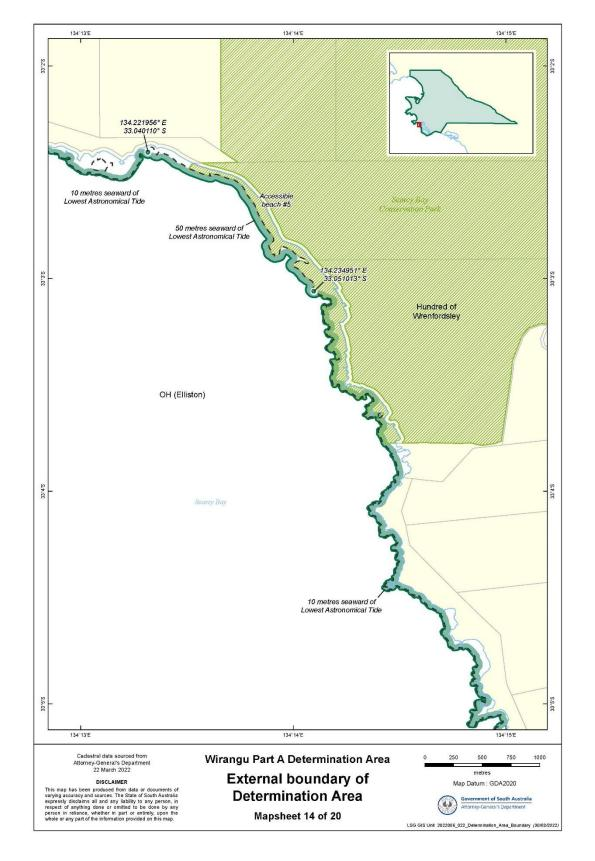




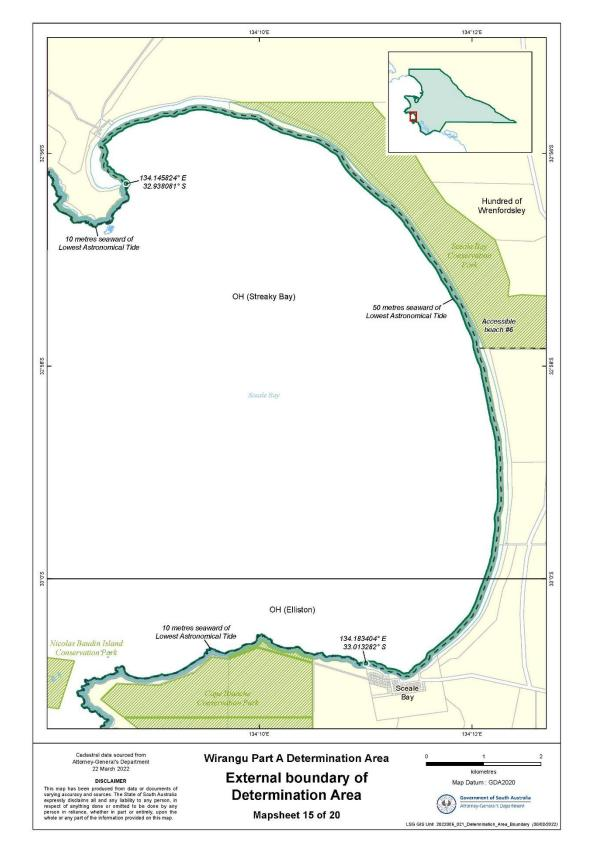




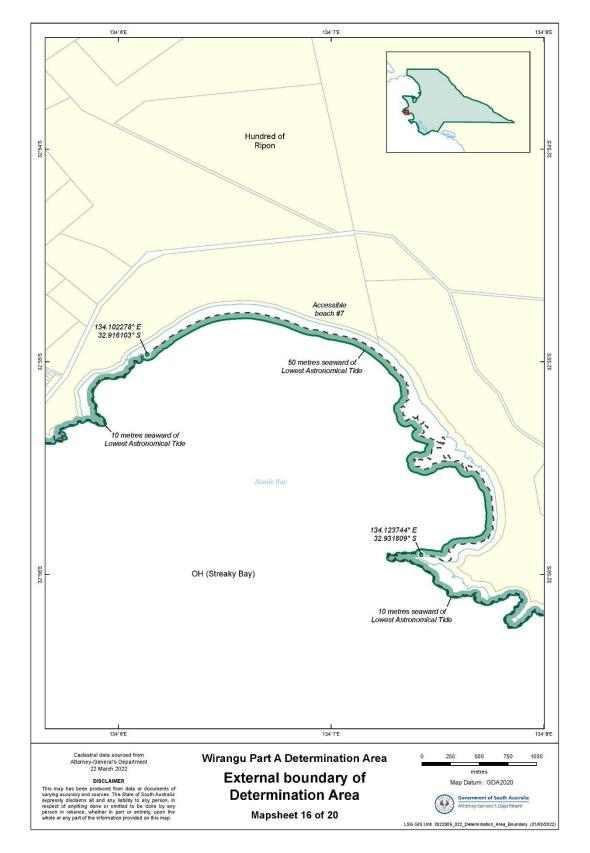














134°6'E 134°7'E 134°8'E 32°50'S 10 metres seaward of Lowest Astronomical Ti OH (Streaky Bay) 134.134013° E 32.844039° S 32°51'S 32"51"5 50 metres seaward of Lowest Astronomical Tic 10 metres seaward of owest Astronomical Tide Accessible beach #8 134.100429° E 32.866672° S 32°52°S 32°52°S Hundred of Ripon 2"53"5 134°6'E 134°7'E 134°8'E Cadastral data sourced from Attorney-General's Department 22 March 2022 500 750 Wirangu Part A Determination Area 250 1000 metres External boundary of DISCLAIMER Map Datum : GDA2020 een produced from data or docur and sources. The State of South a ms all and any liability to any pe ing done or omitted to be done **Determination Area** Government of South Au (0 ce, whether in part or t of the information provi Mapsheet 17 of 20 LSG GIS Unit 2022006_023_Determination_Area_Boundary (31/03/2022



